

Idaho Conservation
Data Center
Idaho Department of
Fish and Game
PO Box 25

Boise, Idaho 83707



Canada Lynx Habitat Inventory-Latour Divide and Lookout Mountain, Idaho

Jennifer J. Miller Steven K. Rust

2004



TABLE OF CONTENTS

INTRODUCTION	1
METHODS	1
RESULTS	2
DISCUSSION	6
LITERATURE CITED	12
APPENDIX 1	14
APPENDIX 2	
APPENDIX 3	25

INTRODUCTION

The Canada lynx (*Lynx canadensis*) is a wide ranging forest carnivore. Large feet and long legs distinguish the medium-sized cat as a species that is highly adapted to travel in deep snow characteristic of the boreal and western montane and subalpine regions of North America. Lynx is a specialized predator and uses environments dominated by coniferous or mixed coniferous-deciduous forest with dense undergrowth, but may also utilize open forest, rocky areas, and tundra to forage for abundant prey (Groves et al. 1997; Ruediger et al. 2000).

In Idaho lynx are predicted to occur in montane and subalpine coniferous forest habitats (at generally > 4,000 ft. elevation) as far south in the west as the northern Salmon River and Lemhi mountains and east and south on the Yellowstone Highlands and Caribou Range (McKelvey 2000; Wisdom et al. 2000). Several lynx occurrences are known from the Coeur d'Alene River, St. Joe River, and St. Maries River basins (Idaho Conservation Data Center 2003). Additional references on the occurrence, ecology, and conservation of lynx in Idaho include Clark et al. (1989); Idaho Conservation Effort (1998); Koehler and Aubry (1994); Koehler and Hornocker (1979); Lewis and Wenger (1998); Rust (1946); and Terra-Berns et al. (2000). Gaines et al. (2000) and Carrol et al. (2001) provide recent insight to issues concerning lynx habitat conservation planning.

Lynx prey primarily on snowshoe hare (*Lepus americanus*). Thus lynx foraging and denning habitat selection is closely tied to the distribution and quality of snowshoe hare cover and forage habitats. Lynx home range size and population densities vary with the abundance of prey. Population densities are usually < 0.25 lynx per square mile. In western North America home range sizes have been estimated as 15 to 147 square miles (Groves et al. 1997; Ruediger et al. 2000; Ruggiero et al. 2000). Washington State Department of Natural Resources (1996) and Quade (1999) identify 3 primary habitat components for lynx in the Pacific Northwest: (1) foraging habitats that support snowshoe hare and provide hunting cover, (2) denning sites, and (3) dispersal/travel cover. Ruediger et al. (2000) provide a revised approach to lynx habitat classification. In this approach habitat is either suitable or unsuitable. Suitable habitats include denning and forage habitat.

The US Fish and Wildlife Service (USFWS) listed lynx as threatened in March 2000 (U. S. Fish and Wildlife Service 2000 and see U. S. Fish and Wildlife Service 1994, 1997, 1998, 1999). USDI Bureau of Land Management and US Fish and Wildlife Service (2000) and Ruediger et al. (2000) recognize habitat inventory and monitoring as important contributions to the conservation of lynx. The objective of this study is to delineate and describe suitable lynx habitats on Bureau of Land Management (BLM) lands within lynx analysis units (LAUs) on the Upper Columbia-Salmon Clearwater District of northern Idaho. The study is ongoing. In 2000, work was completed in the upper Latour and West Fork Pine Creek drainages (Rust 2000). In 2001, work was completed in the Pine Creek drainage (Rust 2002). In August 2002, work was completed in Ahrs Canyon, upper Rochat Creek, and upper Street Creek drainages within St. Joe River Basin (Rust and Miller 2003).

METHODS

The study area encompasses BLM lands within the following lynx analysis units: Bitterroot Divide South, Freezeout, Grandmother Mtn., Latour Creek, Lost Rocket, Pine Creek, St. Joe Divide West, and St. Joe Divide East. This area occurs within the Coeur d'Alene River, St. Joe River, and St. Maries River basins, east of Coeur d'Alene, Idaho.

We conducted lynx habitat field inventory work in stands targeted as suitable using (1) criteria summarized by Washington State Department of Natural Resources (1996), Ruggiero et al. (2000), and Quade (1999) (Box 1) and (2) vegetation maps prepared by Upper Columbia-Salmon Clearwater District

(2000) and Landscape Dynamics Lab (2002). Lynx habitat field determinations were crosswalked from the Washington State Department of Natural Resources (1996) classification system to the more recent classification of Ruediger et al. (2000) using the convention shown in Box 1. Vegetation covertype mapping units are classified using the system identified by Landscape Dynamics Lab (2002) (Table 1).

We used both stand level and fixed area sampling techniques to document the composition and structure of targeted stands. Stand level point observation data are intended to rapidly accumulate a large number of geographically-referenced points where knowledge of the vegetation is linked to base environmental data such as elevation, slope aspect, and slope gradient. On a walking route through an area selected for study, data on the plant association, ecological condition, seral status, and the physical environment are collected. New data are collected as a new plant association is encountered or with any significant change in the environmental parameters (slope, aspect, elevation), structural condition, seral status, or ecological condition. Quantitative composition and structure data were collected on 0.1 acre plots using the methods of Bourgeron et al. (1991) and USDA Forest Service (1992). We used conventions modified from Hall et al. (1995) to classify forest stand structural condition and seral status. Geographical positioning system data were collected for plot locations using a Garmin navigation grade unit.

The focus of field reconnaissance was to inventory lynx habitat on BLM lands. The condition and status of lynx habitats on adjacent lands (not managed by the BLM) may, however, influence management on Bureau lands. For this reason, an effort is made to interpolate results across entire LAUs. Interpolation of habitat conditions was conducted using vegetation coverages for the area (Upper Columbia-Salmon Clearwater District 2000; Landscape Dynamics Lab 2002), Landsat TM imagery, digital orthophotography, general patterns in the environmental distribution of sampled habitats, panoramic photographic series, and reconnaissance field notes.

RESULTS

Lynx habitat field inventories occurred in upper West Fork of Pine Creek, Mt. Wiessner, Fortynine Meadows, and along established Ridgetrail 52 between Orphan Pt. and Breezy Pt., which passes across Lookout Mountain in July and August 2003. For purposes of discussion these sample areas are referred to as upper West Fork of Pine Creek, Mt. Wiessner, Fortynine Meadows, and Lookout Mountain. Fiftyseven plots (including both stand level point observation and fixed area ecology plots) were located in 24 stands that total (approximately) 2789.94 acres. The cumulative extent of stands visited during the 2000 through 2003 field seasons is shown in Figure 1 and 2. A detailed summary of 2000 through 2003 field inventory results is provided in Appendix 2.

Table 2 shows the percentage of lynx habitat observed in lynx analysis units visited for the 2000 through 2003 field seasons. Lynx forage and travel were the most abundant habitat types observed. Habitat suitable for lynx denning was the least.

Additional information on stand composition and structure was acquired through the use of georeferenced photo-points. Field observations and information provided by Upper Columbia-Salmon Clearwater District (2000) and Landscape Dynamics Lab (2002) were combined to interpolate the occurrence of lynx habitats within upper West Fork of Pine Creek, Mt. Wiessner, Fortynine Meadows, and Lookout Mountain. The cumulative extent of lynx habitats interpolated through 2000 and 2003 field work is shown in Figure 3 and 4.

Snowshoe hare were not observed during the 2003 field season. Snowshoe hare browse and scat, however, were observed on plots located in the Fortynine Meadows and Lookout Mountain inventoried

General definition of lynx habitat: sites capable of maintaining \geq 180 trees per acre (tpa) or \geq 70 percent canopy cover of mature trees, with (in either case) tree foliage extending at least 3.3 feet above the mean annual average snow depth.

Lynx habitat components:

Lynx Conservation Assessment and Strategy (LCAS)			WDNR	Descriptions
Lynx habitat	Denning		Denning habitat	Habitat used during parturition and rearing of young until they are mobile. The component appears to be large amounts of course and woody debris, either down logs or root wads. Course woody debris provides escape and thermal cover for kittens. Denning habitat may be found either in older mature forest of conifer or mixed conifer/deciduous types, or in regenerating stands (>20 years since disturbance), Denning habitat must be located within daily travel distance of foraging habitat (typical maximum daily distance for females is 3-6 miles).
	Forage	High quality	Forage habitat	Habitat that supports primary prey (snowshoe hare) and/or important alternate prey (especially red squirrels) that are available to lynx. The highest quality snowshoe hare habitats are those that support a high density of young trees or shrubs (>4500 stems or branches per acre), tall enough to protrude above the snow. These conditions may occur in early successional stands following some type of disturbance, or in older forests with a substantial understory of shrubs and young conifer trees. Course woody debris, especially in early successional stages (created by harvest regeneration units and large fires), provides important cover for snowshoe hares and other prey. Red squirrel densities tend to be highest in mature cone-bearing forests with substantial quantities of course woody debris.
		Low quality	Travel habitat	Forested habitats that provide limited snowshoe hare forage habitat and limited denning habitat. Tree canopies are at least 3.3 feet taller than the average snow depth. Tree canopies provide > 70 percent cover.
	Currently unsuitable		Temporary non-lynx habitat	Areas within identified/mapped lynx habitat that are in early successional stages as a result of recent fires or vegetation management, in which the vegetation has not developed sufficiently to support snowshoe hare populations during all seasons. Management-created openings would likely include clearcut and seed tree harvest units, and might include shelterwood and commercially-thinned stands depending on size and remaining stand composition and structure.
Non lynx habitat	ı		Non-lynx habitat	Areas such as lakes, low elevation ponderosa pine forest, and alpine tundra that do not support snowshoe hare populations and are not considered to be capable of providing lynx habitat.

Box 1. Classification of lynx habitats. Lynx habitats identified by Washington Department of Natural Resources (1996) (WDNR), Ruggiero et al. (2000), Quade (1999), and Ruediger et al. (2000) (LCAS) are summarized.

Table 1. Summary of vegetation covertype classification. Vegetation covertype classes occurring within the lynx analysis units on Upper Columbia-Salmon Clearwater District are listed by map unit code and with percent of occurrence. Covertypes are classified as suitable lynx habitat (S); unsuitable, temporary non-lynx habitat (U); or unsuitable, non-lynx habitat (N). Data are drawn from Landscape Dynamics Lab (2002). The covertype classification is modified from Landscape Dynamics Lab (2002).

Map Code	Covertype Name	Suitability	Percent
3101	Foothills Grassland	N	< 0.1
3104	Montane Parklands and Subalpine Meadows	N	1.8
3202	Warm Mesic Shrubland	U	4.4
4102	Broadleaf Forest	N	< 0.1
4201	Engelmann Spruce (>66 percent cover)	S	2.9
4203	Lodgepole Pine (> 66 percent cover)	S	7.0
4206	Ponderosa Pine (> 66 percent cover)	N	0.5
4207	Grand Fir (> 66 percent cover)	S	3.3
4208	Subalpine Fir (> 66 percent cover)	S	6.8
4210	Western Red Cedar (> 66 percent cover)	S	2.0
4211	Western Hemlock (> 66 percent cover)	S	3.3
4212	Douglas-fir (> 66 percent cover)	N	7.3
4215	Western Larch (> 66 percent cover)	N	3.2
4220	Mixed Subalpine Forest (subalpine fir, mountain hemlock, Douglas-fir, Engelmann spruce, lodgepole pine)	S	8.2
4221	Mixed Mesic Forest (western redcedar, western hemlock, Douglas-fir, Engelmann spruce, western larch, grand fir, lodgepole pine, western white pine)	S	21.2
4222	Mixed Xeric Forest (ponderosa pine, Douglas-fir, lodgepole pine)	N	0.6
4223	Douglas Fir-Lodgepole Forest (> 80 percent cover)	S	2.1
4225	Douglas-fir-Grand Fir Forest (> 80 percent cover)	S	10.3
4226	Western Red Cedar-Grand Fir Forest (> 80 percent cover)	S	3.2
4227	Western Red Cedar-Western Hemlock Forest (> 80 percent cover)	S	0.5
4228	Western Larch-Lodgepole Forest (>80percent cover)	S	3.0
4229	Western Larch-Douglas-fir Forest (> 80 percent cover)	S	4.8
4301	Mix Needleleaf/Broadleaf Forest	S	0.1
5000	Water	N	< 0.1
6101	Needleleaf Dominated Riparian (> 66 percent relative cover)	S	0.8
6102	Broadleaf Dominated Riparian (> 66 percent relative cover)	N	< 0.1
6103	Needleleaf-Broadleaf Riparian Forest (> 25 percent and < 66 percent broadleaf, > 25 percent and < 66 percent needleleaf relative cover)	S	< 0.1
6104	Mixed Riparian (forest and non-forest)	S	0.2
6201	Graminoid and Forb Dominated Riparian (<15percent total shrub cover)	N	< 0.1
6202	Shrub Dominated Riparian	U	0.2
6203	Mixed Non-Forest Riparian	U	0.1
7300	Exposed Rock (talus)	N	1.3
7800	Mixed Barren Land	N	0.5

Table 2. Summary of Lynx Analysis Unit (LAU) acres surveyed for 2000 through 2003 field seasons and the percentage of lynx habitat within each LAU.

Lynx Analysis Unit (LAU)	Total acres	Denning %	Forage %	Travel %	Temporary non-lynx %	Non-Lynx %
Freezeout LAU	1,835.00		42.07	38.96	9.10	9.86
Grandmother Mountain LAU	2,230.00		30.81	54.62	2.29	12.3
Latour Creek LAU	15,505.00	0.33	24.89	41.211	15.96	17.61
Lost Rocket LAU	5,257.00		44.85	38.90	8.79	7.46
Marble Mountain LAU	12.00			100.00		
Pine Creek LAU	13,065.00		36.66	36.94	11.24	15.16
St. Joe Divide west LAU	1,089.00		30.67	54.82	5.05	9.46
Upper Fishhook LAU	21.00		100.00			

areas. Locations of snowshoe hare browse observations of 2000 through 2003 field seasons are shown in Figure 2. As observed in previous years within the study area, snowshoe hare winter browse was most frequently observed on *Salix scouleriana*, but also occurred on *Acer glabrum* (Rocky Mountain maple), *Holodiscus discolor* (oceanspray), *Ledum glandulosum* (western Labrador tea), *Menziesia ferruginea* (rusty menziesia), and *Vaccinium membranaceum* (thinleaf huckleberry).

Vascular plant species observed within the study area during the 2000 through 2003 field seasons are listed in Appendix 2.

Following is a more detailed summary of the 2003 field season sample areas:

<u>Upper West Fork of Pine Creek Summary:</u> Ten stands were sampled in the 2003 field season. The area is predominantly suitable lynx habitat classified as forage-low (using conventions of Ruediger et al. (2000); see Box 1). Hare pellets were observed in 1 stand.

Seven plant associations were sampled in the upper West Fork of Pine Creek area. *Tsuga mertensiana/Xerophyllum tenax* (mountain hemlock/common beargrass), *Xerophyllum tenax* and *Abies grandis/Coptis occidentalis* (grand fir/ldaho goldthread) were most frequently observed and were sampled in 3 and 2 stands, respectively. The remaining associations were sampled only once. The *Tsuga mertensiana/Xerophyllum tenax* association is extensive and occurs on broad moderately sloped ridgecrests of various aspects.

The multi-layered stands within the area are predominantly early to mid seral, open (10 to 15 percent canopy cover), and dominated by medium-sized trees. *Tsuga mertensiana* and *Abies lasiocarpa* (subalpine fir) are the dominant overstory species. In the understory *Acer glabrum* and *Salix scouleriana* (Scouler's willow) (shrubs > 2 meters in height) form dense patchy thickets with *Vaccinium membranaceum*. Other common understory shrubs include *Amelanchier alnifolia* (Saskatoon serviceberry), *Pachistima myrsinites* (boxwood), and *Spiraea betulifolia* (white spirea). Common and characteristic understory herbs and graminoids include: *Anaphalis margaritacea* (western pearly everlasting), *Arnica cordifolia* (heartleaf arnica), *Carex geyeri* (Geyer's sedge), *Heuchera cylindrica* (roundleaf alumroot), and *Xerophyllum tenax*. All stands sampled in the area are in pristine condition.

Mt. Wiessner Summary: Sixteen stands were sampled in the 2003 field season. The predominant lynx habitat condition is forage-high with a few stands being forage-low. One stand is potential lynx denning. Hare pellets were observed in 2 stands.

Eight plant associations were sampled in the Mt. Wiessner area. *Tsuga mertensiana/Xerophyllum tenax, Xerophyllum tenax* was sampled on 5 stands and was most frequently observed. *Tsuga mertensiana/Menziesia ferruginea* (rusty menziesia), *Xerophyllum tenax* and *Tsuga mertensiana/Xerophyllum tenax, Luzula hitchcockii* (Hitchcock's smooth woodrush) were also sampled on multiple stands. The remaining associations were sampled only once. *Tsuga mertensiana/Xerophyllum tenax, Xerophyllum tenax* is widely distributed in the area on mid- to upper-slope positions of steep to gentle, broad slopes, and (occasionally) ridgecrests. The association is found predominately on southerly aspects.

Stands within the area are late-seral. Structural conditions range from stands dominated by large-diameter trees to stands dominated by medium-sized trees. *Tsuga mertensiana* is the dominant overstory species within the area. Small pockets of tree regeneration are present in understory tree strata depending on site aspect and elevation. Common shrubs within the area include *Salix scouleriana*, *Sorbus scopulina* (Greene's mountain ash), and *Vaccinium membranaceum*. Common and characteristic herbaceous species include: *Epilobium angustifolium* (fireweed), *Luzula hitchcockii*, *Thalictrum occidentale* (western meadow-rue), and *Xerophyllum tenax*. Ungulate sign and small animal burrowing were frequently observed. All stands sampled in the area are in pristine condition.

<u>Fortynine Meadows Summary:</u> Sixteen stands were sampled in the 2003 field season. The predominate lynx habitat condition is forage-high with 50 percent of those stands rated as low quality forage. Twenty-five percent of total stands sampled are temporary non-lynx habitat. Hare pellets and browse were observed in 8 stands.

Ten plant associations were sampled in the Fortynine Meadows area. The most frequently observed association was *Tsuga mertensiana/Clintonia uniflora* (bride's bonnet), *Menziesia ferruginea*. It was sampled in 5 stands. All remaining stands were either sampled once or twice. *Tsuga mertensiana/Clintonia uniflora*, *Menziesia ferruginea* occurs on gentle slopes and toeslopes of various aspects.

Multi-layered stands within the area are mid seral, moderately open (25 to 66 percent canopy cover), and dominated by pole- to medium- size trees. *Tsuga mertensiana* and *Abies lasiocarpa* are the dominant overstory species. *Tsuga mertensiana*, *Abies lasiocarpa*, and *Picea engelmannii* (Engelmann spruce) may be present in the understory tree strata depending on site aspect and elevation. Common shrubs within the area include *Menziesia ferruginea* and *Vaccinium membranaceum*. Common and characteristic herbaceous species include *Clintonia uniflora*, *Coptis occidentalis*, *Goodyera oblongifolia* (western rattlesnake plantain, and *Tiarella trifoliata* (threeleaf foamflower). All stands sampled in the area are in pristine condition.

<u>Lookout Mountain Summary:</u> Thirteen stands were sampled in the 2003 field season. The predominate lynx habitat condition is forage-low. Hare browse and/or pellets were observed in 2 stands.

Eight plant associations were sampled in the Lookout Mountain area. *Tsuga mertensiana/Menziesia ferruginea, Luzula hitchcockii* was sampled on 3 stands and was most frequently observed. All other associations were either sampled once or twice. *Tsuga mertensiana/Menziesia ferruginea, Luzula hitchcockii* is continuous across gentle to moderate slopes of predominately northwesterly aspects.

The multi-layered stands are late seral. Structural conditions range from stands dominated by giant-diameter trees to stands dominated by large-sized trees, and moderate to dense (>40 percent) canopy cover. The dominant overstory species include *Tsuga mertensiana* and *Abies lasiocarpa*. Depending on site conditions *Tsuga mertensiana* and *Abies lasiocarpa* may be found in the understory tree strata. Common shrubs include *Menziesia ferruginea*, *Vaccinium membranaceum*, and *V. scoparium* (grouse whortleberry). Common herbaceous species include: *Luzula hitchcockii*, *Veratrum viride* (green false hellebore), and *Xerophyllum tenax*. Small mammal burrowing and bear scat were observed. All stands sampled are in pristine condition.

DISCUSSION

Lynx utilize a wide range of different habitats throughout the year. Lynx population dispersal and growth are limited, however, by the availability and quality of winter forage habitat. The value, or functionality, of winter forage habitat is dependent on the availability and proximity of denning habitat. Factors that contribute to the distribution and extent of lynx habitats within the study area include: relatively steep gradients in atmospheric and soil moisture availability and soil temperature; disturbance history, particularly the relatively severe fire season of 1910; the mix of public and private land ownerships; and a history of relatively extensive timber harvesting and mining.

The diversity of forest stand structural and seral conditions present within the study area provides a range of lynx winter forage habitats of varying suitability. Due to the continual change in forest stand composition and structure, the availability of suitable lynx forage habitats is spatially and temporally dynamic. Patterns in the distribution and characteristics of forage habitat observed in upper West Fork of

Pine Creek, Mt. Wiessner, Fortynine Meadows, and Lookout Mountain were similar to those observed in previous years within the study area (Rust 2000, Rust 2002; Rust and Miller 2003). Non-suitable, shrubdominated stands are, however, comparatively more abundant in the Fortynine Meadows area, due to the extent of recent harvest activity at this site.

Lynx forage habitats were observed primarily on high-slope to mid-slope positions of major ridges and watershed divides. Stands classified as winter forage habitat are primarily mid-seral and dominated by medium-sized (9.0 - 20.9 inch dbh) trees. These stands are in the stem exclusion and understory reinitiation stages of stand development (using the terminology of Oliver and Larson 1996). Stands in the early stages of stem exclusion typically posses remnant lynx winter forage habitat characteristics (suitable hare forage and understory cover) and are currently progressing toward a less suitable condition. As relatively dense pole-sized trees compete for limited growing space, foliage is increasingly more concentrated in the upper portion of the canopy, leaving an open understory of shade tolerant, medium-height shrubs and perennial forbs.

Stands in the late stages of stem exclusion (to early stages of understory re-initiation) are progressing toward more suitable lynx winter forage habitat conditions. The mortality of overstory trees allows increasing understory establishment of conifers (which provide understory hiding cover for hare) and reinitiation of growth of deciduous shrub forage. In many stands bark beetle mortality in lodgepole pine is promoting stand understory re-initiation processes and increasing the availability of lynx winter forage habitat conditions.

Lynx are specialized predators adapted to life in deep snow characteristic of mountainous regions of western North America. Lynx are known to occur in the Coeur d'Alene, St. Joe, and St. Maries river basins. USDI Bureau of Land Management and US Fish and Wildlife Service (2000) identify habitat inventory and monitoring as important contributions to the conservation of lynx. The objective of this multi-year study is to delineate potential lynx habitats on BLM lands within LAUs on the Upper Columbia-Salmon Clearwater District. Lynx forage and denning habitats and a snowshoe hare prey base were observed and documented in upper West Fork of Pine Creek, Mt. Wiessner, Fortynine Meadows, and Lookout Mountain within Pine Creek, Grandmother Mountain, Freezeout, Upper Fishhook and Lost Rocket LAUs.

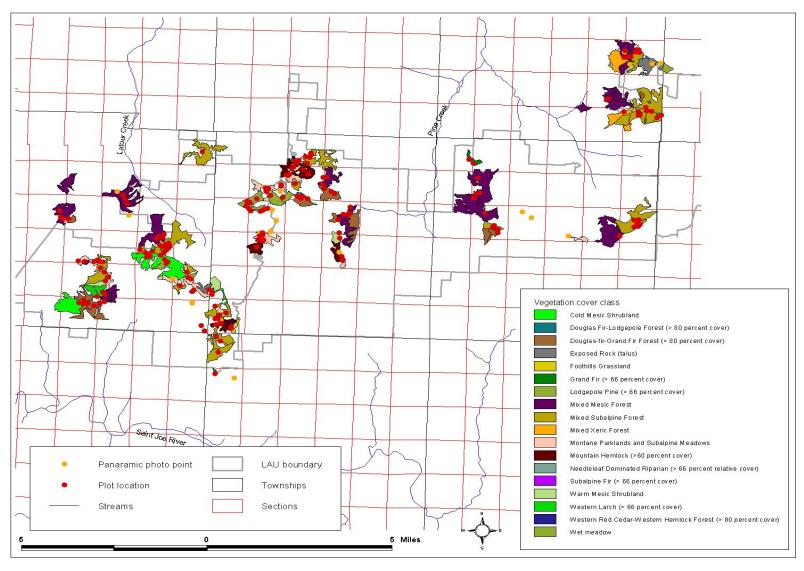


Figure 1. Summary of lynx habitat inventories in northern portion of study area, Latour Creek and Pine Creek LAUs. The locations of 2000 through 2003 field season sample plots, panoramic photo points, and sampled stands are shown.

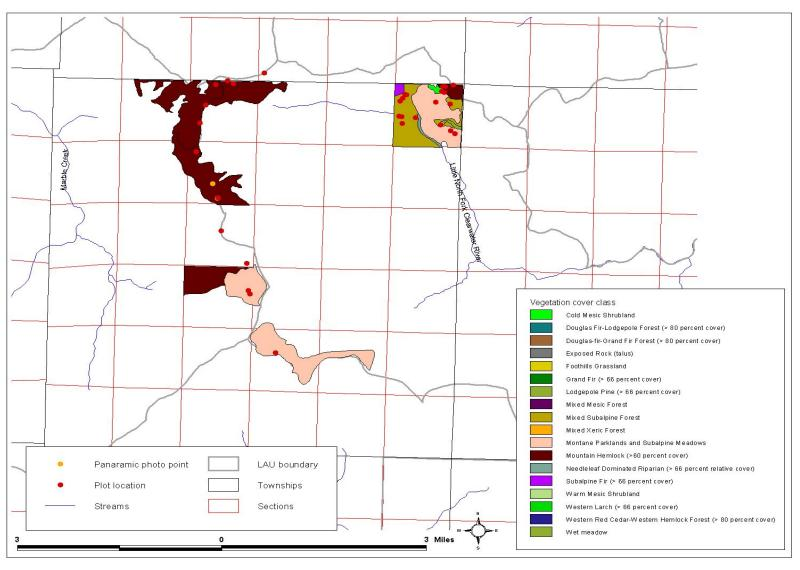


Figure 2. Summary of lynx habitat inventories in southern portion of study area, Grandmother Mountain, Freezeout, Upper Fishhook, and Lost Rocket LAUs. The locations of 2000 through 2003 field season sample plots, panoramic photo points, and sampled stands are shown.

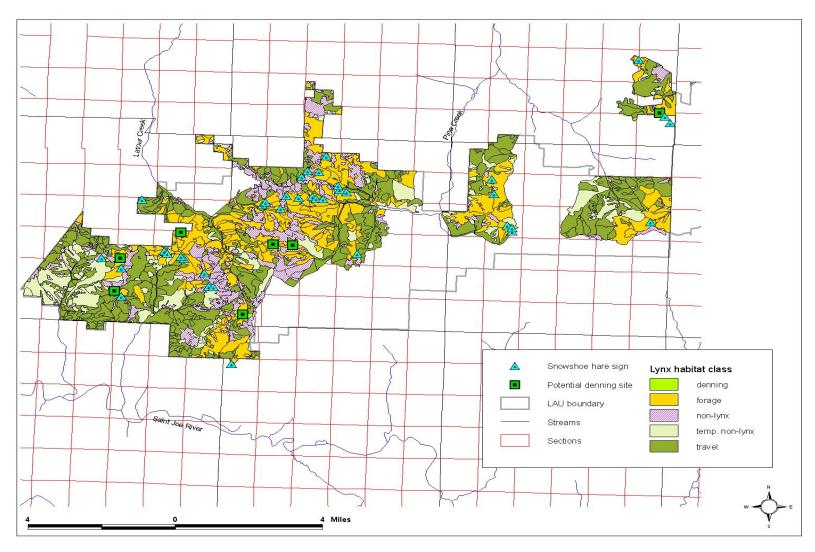


Figure 3. Lynx habitats in northern portion of the study area, Latour Creek and Pine Creek LAUs. Lynx habitat classes are interpolated from 2000 through 2003 field observations. Stands actually sampled are shown in Figure 1. Snowshoe hare and small potential denning site observation points are shown in relation to observed and interpolated lynx habitat.

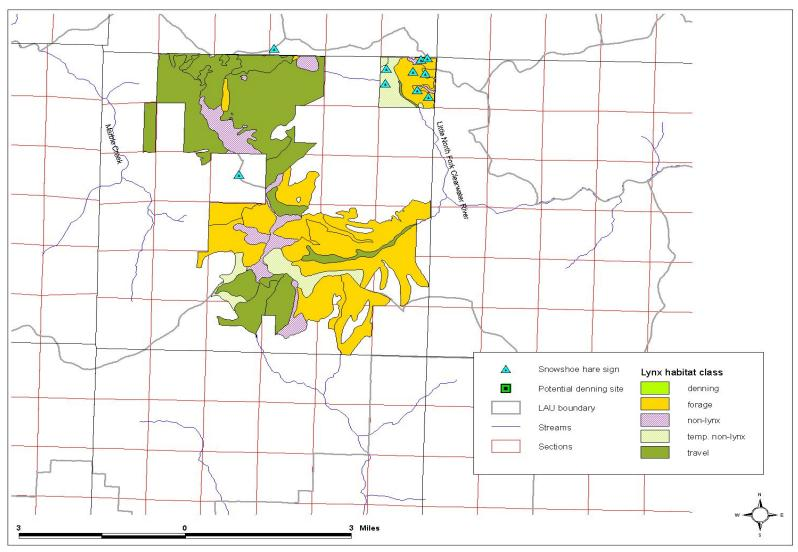


Figure 4. Lynx habitats in southern portion of study area, Grandmother Mountain, Freezeout, Upper Fishhook, and Lost Rocket LAUs. Lynx habitat classes are interpolated from 2000 through 2003 field observations. Stands actually sampled are shown in Figure 2. Snowshoe hare and small potential denning site observation points are shown in relation to observed and interpolated lynx habitat.

LITERATURE CITED

- Bourgeron, P. S., R. L. DeValice, L. D. Engelking, G. Jones, E. Muldavin. 1991. WHTF site and community survey manual. Version 92B. Western Heritage Task Force, Boulder, Co. 24 pp.
- Carrol, C., R. F. Noss, and P. C. Paquet. 2001. Carnivores as focal species for conservation planning in the Rocky Mountain Region. Ecological Applications 11(4): 961 980.
- Clark, T. W., A. H. Harvey, R. D. Dorn, D. L. Genter, and C. Groves, eds. 1989. Rare, sensitive, and threatened species of the Greater Yellowstone Ecosystem. Northern Rockies Conservation Cooperative, Montana Natural Heritage Program, The Nature Conservancy, and Mountain West Environmental Services. 153 pp.
- Cooper, S. V., K. E. Neiman, and D. W. Roberts. 1991. Forest habitat types of northern Idaho: a second approximation. USDA Forest Service General Technical Report INT-236. Intermountain Research Station, Ogden. 143 pp.
- Gaines, W. L., P. Singleton, and A. L. Gold. 2000. Conservation of rare carnivores in the North Cascades Ecosystem, western North America. Natural Areas Journal 20(4): 366 375.
- Groves, C. R., B. Butterfield, A. Lippincott, B. Csuti, and J. M. Scott. 1997. Atlas of Idaho's Wildlife: integrating Gap Analysis and Natural Heritage information. Idaho Department of Fish and Game, Nongame and Endangered Wildlife Program, Boise. 372 pp.
- Hall, F. C., L. Bryant, R. Clausnitzer, K. Geier-Hayes, R. Keane, J. Kertis, A. Shlisky, and R. Steele. 1995. Definitions and codes for seral status and structure of vegetation. General Technical Report PNW-GTR-363. USDA Forest Service, Pacific Northwest Research Station, Portland. 39 pp.
- Hitchcock, C. L. and A. Cronquist. 1973. Flora of the Pacific Northwest. University of Washington Press, Seattle. 730 pp.
- Idaho Conservation Data Center. 2003. Biological and conservation data system, animal element occurrence record database. Idaho Department of Fish and Game, Boise.
- Idaho Conservation Effort. 1998. Canada lynx in Idaho: past, present, and future. Bureau of Land Management, Idaho Dept. of Fish and Game, U.S. Fish and Wildlife Service, U.S.D.A. Forest Service, Idaho Dept. of Parks and Recreation. 79 pp. Draft.
- Koehler, G. M. and K. B. Aubry. 1994. Lynx. Pages 74-98 in Ruggiero, L. F., K. B. Aubry, S. W. Buskirk, L. J. Lyon, and W. J. Zielinski, eds. The scientific basis for conserving forest carnivores: American marten, fisher, lynx, and wolverine in the western United States. USDA Forest Service General Technical Report RM-254.
- Koehler, G. M. and M. G. Hornocker. 1979. A winter survey of threatened, endangered, and status undetermined species in north Idaho. Idaho Cooperative Wildlife Research Unit, University of Idaho, Moscow. 30 pp.
- Landscape Dynamics Lab. 2002. GRID IDVEG Idaho Land Cover. Idaho Cooperative Fish and Wildlife Research Unit, Moscow.
- Lewis, L. and C. R. Wenger. 1998. Idaho's Canada lynx: pieces of the puzzle. Idaho Bureau of Land Management Technical Bulletin 98-11. 20 pp.
- McKelvey, K. S. 2000. History and distribution of lynx in the contiguous United States. In: Ruggiero, L. F., K. B. Aubry, S. W. Buskirk, G. M. Koehler, C. J. Krebs, K. S. McKelvey, and J. R. Squires. 2000. Ecology and conservation of lynx in the United States. University Press of Colorado, Boulder. 480 pp.
- Oliver, C. D. and B. C. Larson. 1996. Forest Stand Dynamics. John Wiley and Sons, New York. 520 pp.
- Quade, C., editor. 1999. Lynx habitat field reference notebook. Interagency Lynx Committee. Washington State Department of Natural Resources, Washington Department of Fish and Wildlife, USDA Forest Service, Olympia. 70 pp.
- Ruediger, B., J. Claar, S. Gniadek, B. Holt, L. Lewis, S. Mighton, B. Naney, G. Patton, T. Rinaldi, J. Trick, A. Vandehey, F. Wahl, N. Warren, D. Wenger, and A. Williamson. 2000. Canada lynx conservation assessment and strategy. USDA Forest Service, USDI Fish and Wildlife Service, USDI Bureau of Land Management, and USDI National Park Service. Forest Service Publication #R1-00-53, Missoula. 142 pp.
- Ruggiero, L. F., K. B. Aubry, S. W. Buskirk, G. M. Koehler, C. J. Krebs, K. S. McKelvey, and J. R. Squires. 2000. Ecology and conservation of lynx in the United States. University Press of Colorado, Boulder. 480 pp.
- Rust, H. J. 1946. Mammals of northern Idaho. Journal of Mammology 27: 308-327.
- Rust, S. K. 2000. Lynx habitat inventory Latour and Pine Creeks, Coeur D'Alene Basin, Idaho. Unpublished report prepared for USDI Bureau of Land Management, Upper Columbia- Salmon Clearwater District by Idaho Conservation Data Center, Department of Fish and Game, Boise. 20 pp.

- Rust, S. K. 2002. Lynx habitat inventory Pine Creeks, Coeur D'Alene Basin, Idaho. Unpublished report prepared for USDI Bureau of Land Management, Upper Columbia- Salmon Clearwater District by Idaho Conservation Data Center, Department of Fish and Game, Boise. 24 pp.
- Rust, S. K. and J. J. Miller. 2003. Canada lynx habitat inventory -- St. Joe Divide, Idaho. Unpublished report prepared for USDI Bureau of Land Management, Upper Columbia- Salmon Clearwater District by Idaho Conservation Data Center, Department of Fish and Game, Boise. 28 pp.
- Terra-Berns, M., P. Call, C. E. Harris, L. Lewis, C. Vullo, C. R. Wenger, and G. Wright. 2000. Canada lynx in Idaho: Species conservation assessment. Idaho Conservation Effort, Idaho Department of Fish and Game, Boise.
- U. S. Fish and Wildlife Service. 1994. Endangered and threatened wildlife and plants; 12-month finding for a petition to list as endangered or threatened the contiguous United States population of the Canada lynx. Federal Register 59(247): 66507-66509.
- U. S. Fish and Wildlife Service. 1997. Endangered and threatened wildlife and plants: 12-month finding for a petition to list the contiguous United States population of the Canada lynx. Federal Register 62(101): 28653-28657.
- U. S. Fish and Wildlife Service. 1998. Endangered and threatened wildlife and plants: proposal to list the contiguous United States distinct population segment of the Canada lynx. Proposed rule. Federal Register 63(130): 36993-37013.
- U. S. Fish and Wildlife Service. 1999. Endangered and threatened wildlife and plants: notice of 6-month extension on the proposed rule to list the contiguous United States distinct population segment of the Canada lynx as Threatened. Proposed Rule. Federal Register 64(130): 36836-36837.
- U. S. Fish and Wildlife Service. 2000. Endangered and threatened wildlife and plants: determination of threatened status for the contiguous U. S. distinct population segment of the Canada lynx and related rule. Final Rule. Federal Register 65(58): 16051-16086.
- Upper Columbia-Salmon Clearwater District. 2000. Vegetation map of the Coeur d'Alene River Basin. Unpublished geographic information system map theme prepared by USDI Bureau of Land Management, Upper Columbia-Salmon Clearwater District, Coeur d'Alene.
- USDA Forest Service. 1992. Ecosystem Inventory and Analysis Guide (7/92). Northern Region, Missoula, MT.
- USDI Bureau of Land Management and U. S. Fish and Wildlife Service. 2000. Canada lynx conservation agreement.
- Washington State Department of Natural Resources. 1996. Lynx habitat management plan for DNR managed lands. Washington State Department of Natural Resources, Olympia.
- Wisdom, M. J., R. S. Holthausen, B. C. Wales, C. D. Hargis, V. A. Saab, D. C. Lee, W. J. Hann, T. D. Rich, M. M. Rowland, W. J. Murphy, and M. R. Eames. 2000. Source habitats for terrestrial vertebrates of focus in the interior Columbia Basin: broad-scale trends and management implications. Gen. Tech. Rep. PNW-GTR-485, USDA Forest Service, Pacific Northwest Research Station, Portland. 3 volumes.

Appendix 1. Plant associations (4 letter code, scientific and common names) observed during the 2000 through 2003 field seasons within Latour Creek, Pine Creek, and Widow Mountain LAUs. Plant associations are listed alphabetically. Plant association codes and classifications follow Cooper et al. (1991).

Association Code	Scientific Name	Common Name
ABGR/ACGL, ACGL	Abies grandis/Acer glabrum, Acer glabrum	grand fir/Rocky Mountain maple, Rocky Mountain maple
ABGR/ACGL, PHMA	Abies grandis/Acer glabrum, Physocarpus malvaceus	grand fir/Rocky Mountain maple, mallow ninebark
ABGR/CLUN, CLUN	Abies grandis/Clintonia uniflora, Clintonia uniflora	grand fir/bride's bonnet, bride's bonnet
ABGR/CLUN, PHMA	Abies grandis/Clintonia uniflora, Physocarpus malvaceus	grand fir/bride's bonnet, mallow ninebark
ABGR/CLUN, XETE	Abies grandis/Clintonia uniflora, Xerophyllum tenax	grand fir/mallow ninebark, common beargrass
ABGR/COOC	Abies grandis/Coptis occidentalis	grand fir/ldaho goldthread
ABGR/VAGL	Abies grandis/Vaccinium globulare	grand fir/thinleaf huckleberry
ABLA/CACA, LEGL	Abies lasiocarpa/Calamagrostis canadensis, Ledum glandulosum	subalpine fir/bluejoint, western Labrador tea
ABLA/PHMA	Abies lasiocarpa/Physocarpus malvaceus	subalpine fir/mallow ninebark
ABLA/STAM, STAM	Abies lasiocarpa/Streptopus amplexifolius, Streptopus amplexifolius	subalpine fir/claspleaf twistedstalk, claspleaf twistedstalk
ABLA/STAM, LICA	Abies lasiocarpa/Streptopus amplexifolius, Ligusticum canbyi	subalpine fir/claspleaf twistedstalk, Canby's licorice-root
ABLA/XETE, VAGL	Abies lasiocarpa/Xerophyllum tenax, Vaccinium globulare	subalpine fir/common beargrass, thinleaf huckleberry
ABLA/XETE, VASC	Abies lasiocarpa/Xerophyllum tenax, Vaccinium scoparium	subalpine fir/common beargrass, grouse whortleberry
ABLA/XETE, XETE	Abies lasiocarpa/ Xerophyllum tenax, Xerophyllum tenax	subalpine fir/common beargrass, common beargrass
AGTR-FEVI	Agropyron trachycaulum-Festuca viridula	slender wheatgrass- greenleaf fescue
ALSI	Allium simillimum	simil onion
CAAQ	Carex aquatilis	water sedge
DECE GRAM MEADOW	Deschampsia cespitosa Graminoid Meadow	tufted hairgrass Graminoid Meadow
FEVI/ASFO	Festuca viridula/Aster foliaceus	greenleaf fescue/aster
FEVI-AGTR	Festuca viridula-Agropyron trachycaulum	greenleaf fescue-slender wheatgrass
FEVI-CAHO	Festuca viridula-Carex hoodii	greenleaf fescue-Hood's sedge
FEVI-CAPU	Festuca viridula-Calamagrostis purpurascens	greenleaf fescue-purple reedgrass
GRAM MEADOW	Graminoid Meadow	Graminoid Meadow
HODI/CARU	Holodiscus discolor/Calamagrostis rubescens	oceanspray/pinegrass
PHEM	Prunus emarginata	bittercherry
PREM/AGTR?	Prunus emarginata/Agropyron trachycaulum	bittercherry/slender wheatgrass
PSME/PHMA, PIPO	Pseudotsuga menziesii/Physocarpus malvaceus, Pinus ponderosa	Douglas-fir/mallow ninebark, ponderosa pine
SPBE/AGTR	Spiraea betulifolia/Agropyron trachycaulum	white spirea/slender wheatgrass
THPL/CLUN, CLUN	Thuja plicata/Clintonia uniflora, Clintonia uniflora	western red cedar/bride's bonnet, bride's bonnet
THPL/CLUN, XETE	Thuja plicata/Clintonia uniflora, Xerophyllum tenax	western red cedar/bride's bonnet, common beargrass
THPL/CLUN, MEFE	Thuja plicata/Clintonia uniflora, Menziesia ferruginea	western red cedar/bride's bonnet, rusty menziesia
TSHE/ASCA, ASCA	Tsuga heterophylla/Asarum caudatum, Asarum caudatum	western hemlock/British Columbia wildginger, British Columbia wildginger

Association Code	Scientific Name	Common Name
TSHE/CLUN, CLUN	Tsuga heterophylla/Clintonia uniflora, Clintonia uniflora	western hemlock/bride's bonnet, bride's bonnet
TSHE/CLUN, MEFE	Tsuga heterophylla/Clintonia uniflora, Menziesia ferruginea	western hemlock/bride's bonnet, rusty menziesia
TSHE/CLUN, XETE	Tsuga heterophylla/Clintonia uniflora, Xerophyllum tenax	western hemlock/bride's bonnet, common beargrass
TSHE/GYDR	Tsuga heterophylla/Gymnocarpium dryopteris	western hemlock/western oakfern
TSME/CLUN	Tsuga mertensiana/Clintonia uniflora	mountain hemlock/bride's bonnet
TSME/CLUN, CLUN	Tsuga mertensiana/Clintonia uniflora, Clintonia uniflora	mountain hemlock/bride's bonnet, bride's bonnet
TSME/CLUN, MEFE	Tsuga mertensiana/Clintonia uniflora, Menziesia ferruginea	mountain hemlock/bride's bonnet, rusty menziesia
TSME/LUHI	Tsuga mertensiana/Luzula hitchcockii	mountain hemlock/Hitchcock's smooth woodrush
TSME/MEFE, LUHI	Tsuga mertensiana/Menziesia ferruginea, Luzula hitchcockii	mountain hemlock/rusty menziesia, Hitchcock's smooth woodrush
TSME/MEFE, MEFE	Tsuga mertensiana/Menziesia ferruginea, Menziesia ferruginea	mountain hemlock/rusty menziesia, rusty menziesia
TSME/MEFE, XETE	Tsuga mertensiana/Menziesia ferruginea, Xerophyllum tenax	mountain hemlock/rusty menziesia, common beargrass
TSME/STAM, MEFE	Tsuga mertensiana/Streptopus amplexifolius, Menziesia ferruginea	mountain hemlock/claspleaf twistedstalk, rusty menziesia
TSME/XETE	Tsuga mertensiana/Xerophyllum tenax	mountain hemlock/common beargrass
TSME/XETE, LUHI	Tsuga mertensiana/Xerophyllum tenax, Luzula hitchcockii	mountain hemlock/common beargrass, Hitchcock's smooth woodrush
TSME/XETE, MEFE	Tsuga mertensiana/Xerophyllum tenax, Menziesia ferruginea	mountain hemlock/common beargrass, rusty menziesia
TSME/XETE, VASC	Tsuga mertensiana/Xerophyllum tenax, Vaccinium scoparium	mountain hemlock/common beargrass, grouse whortleberry
TSME/XETE, XETE	Tsuga mertensiana/Xerophyllum tenax, Xerophyllum tenax	mountain hemlock/common beargrass, common beargrass
VAME/FEVI	Vaccinium membranaceum/Festuca viridula	thinleaf huckleberry/greenleaf fescue
VAME/XETE	Vaccinium membranaceum/Xerophyllum tenax	thinleaf huckleberry/common beargrass
XETE/CAGE	Xerophyllum tenax/Carex geyeri	common beargrass/Geyer's sedge

Appendix 2. Detailed summary of field inventory results. Selected data collected on ecology plots during the 2000 through 2003 field seasons are listed with data for spatially associated vegetation map polygons. Data for the *polygon label* and *assigned cover class* are from Upper Columbia-Salmon Clearwater District (2000) or (for entries beginning "stjo") Landscape Dynamics Lab (2002). Lynx habitat classes are defined in Box 1. Cover class codes correspond to Table 1. Plant association codes and classification follows Cooper et al. (1991). The plant community nomenclature applied here is: plant association refers to the potential natural vegetation that occupies a habitat type. Keys to structural and ecological condition codes are given at the end of the table.

Plot id	Plant association	Series	Seral status	Structural	Ecological	Polygon label	Lynx_habit	Assigned	Observed cover
				condition	Condition			cover class	class
000728-1051	TSME/MEFE, XETE		mid	mt	A	ROP417	non-lynx	7300	7300
000728-1135	TSME/MEFE, XETE		early-mid	tbdae	A	ROP420	non-lynx	4220	3202
000728-1216	TSME/MEFE, MEFE		mid	mt	Α	ROP948	non-lynx	3203	3203
000728-1322	TSME/STAM, MEFE		mid	mt	Α	ROP488	forage-low	4208	4220
000728-1520	TSME/MEFE, LUHI		mid	mt	Α	ROP500	forage-high	4208	4220
000728-1713	TSME/XETE, LUHI		late	lt	Α	ROP490	non-lynx	7300	3104
000728-1734	TSME/MEFE, LUHI		late	lt	Α	ROP985	forage-high	4220	4220
000728-1808	TSME/XETE, LUHI		late	lt	Α	ROP984	non-lynx	3104	3104
000731-1655	THPL/CLUN, CLUN		mid	mt	A	ROP808	forage-high	4208	4221
000731-1735	TSME/CLUN, MEFE		mid-late	lt	A	ROP810	forage-high	4221	4221
000731-1818	TSME/CLUN, MEFE		mid-late	lt	Α	ROP810	forage-high	4221	4221
000731-1909	ABGR/COOC		mid		Α	ROP813	forage-high	4225	4225
000801-1722	TSME/CLUN, MEFE		mid	mt	Α	ROP830	forage-high	4220	4220
000801-1848		XETE	late	hedae	Α	ROP401	non-lynx	3104	3104
000801-1946	CAAQ		late	hedae	Α	ROP401	non-lynx	3104	3104
000801-2017	TSME/MEFE, XETE		mid	ро	Α	ROP405	forage-high	4220	4220
000802-0931	TSME/XETE, XETE		mid	mt	Α	ROP399	forage-high	4220	4220
000802-1051	TSME/XETE		early-mid	tbdau	Α	ROP837	non-lynx	3203	3203
000802-1131	TSME/MEFE, XETE		mid	mt	Α	ROP399	forage-high	4220	4220
000802-1157	TSME/MEFE, LUHI		mid	mt	Α	ROP900	forage-high	4208	4220
000802-1225	TSME/MEFE, LUHI		mid	mt	A	ROP325	forage-high	4220	4220
000802-1415	TSME/XETE, LUHI		mid	mt	A	ROP325	forage-high	4220	4220
000802-1443	TSME/CLUN, XETE		mid	mt	A	ROP839	forage-high	4220	4220

Plot id	Plant association	Series	Seral status	Structural	Ecological	Polygon label	Lynx_habit	Assigned	Observed cover
				condition	Condition			cover class	class
000802-1550	ALSI		late	tbdae	А	ROP839	forage-high	4220	4220
000802-1636	TSHE/CLUN, MEFE		mid	mt	Α	ROP838	forage-high	4220	4220
000802-1719	TSHE/CLUN, MEFE		mid	mt	Α	ROP830	forage-high	4220	4221
000802-1759	TSHE/GYDR		mid		Α	ROP830	forage-high	4220	4221
000802-1818	TSHE/CLUN, CLUN		mid	mt	Α	ROP325	forage-high	4220	4221
000802-1848	THPL/CLUN, XETE		mid	mt	A	ROP325	forage-high	4220	4221
000802-1919	TSHE/CLUN, CLUN		mid-late	mt	Α	ROP325	forage-high	4220	4221
000802-1951	TSME/MEFE, XETE		mid	mt	Α	ROP325	forage-high	4220	4220
000802-2008	TSME/XETE, LUHI		mid	mt	Α	ROP325	forage-high	4220	4220
000803-1619	TSME/MEFE, XETE		late	Itdau	Α	ROP187	forage-high	4229	4220
000803-1920		XETE	late	hedae	Α	TWI293	non-lynx	3104	3104
000803-1956		FEVI	late	hedae	Α	TWI293	non-lynx	3104	3104
000804-1255	TSME/LUHI		pnc		Α	TWI324	non-lynx	3104	3104
000804-1349	TSME/XETE, XETE		late	mt	Α	TWI324	non-lynx	3104	3104
000804-1359	ABLA/XETE, VASC		mid	It	Α	TWI324	non-lynx	3104	3104
000804-1436	TSME/XETE, XETE		late	It	Α	TWI794	forage-high	4208	4204
000804-1532	TSME/XETE, XETE		late	Itdae	Α	TWI794	forage-high	4208	4204
000804-1654		FEVI	late	hedae	Α	TWI794	non-lynx	4208	3104
000804-1747		XETE	late	hedae	Α	TWI324	non-lynx	3104	3104
000804-1848		XETE	late	hedae	Α	TWI324	non-lynx	3104	3104
000823-1040	TSME/XETE, LUHI		mid	mtdae	Α	TWI317	forage-high	4220	4203
000823-1250	TSME/XETE, XETE		mid	mt	А	TWI317	forage-high	4220	4203
000823-1315	TSME/XETE, XETE		mid-late	mt	A	TWI317	forage-high	4220	4203
000823-1350	TSME/MEFE, MEFE		late	It	A	TWI332	forage-high	4208	4204
000823-1515	TSME/MEFE, XETE		mid	ро	A	TWI332	forage-high	4208	4208
000823-1540	TSHE/GYDR		late		A	TWI316	forage-high	6101	6101
000823-1645	TSME/CLUN, XETE		early-mid	mt	A	TWI316	forage-high	6101	6101
000823-1720	TSME/XETE, XETE		early	mt	Α	TWI314	forage-high	4220	4203

Plot id	Plant association	Series	Seral status	Structural	Ecological	Polygon label	Lynx_habit	Assigned	Observed cover
				condition	Condition			cover class	class
000823-1745	TSME/CLUN, MEFE		early-mid	mt	A	TWI314	forage-high	4220	4203
000823-1830	TSME/CLUN, XETE		early-mid	mt	A	TWI314	forage-high	4220	4203
000823-1930	TSME/XETE, XETE		early-mid	mt	Α	TWI314	forage-high	4220	4203
000824-0925	TSME/XETE, VASC		mid-late	mt	AB	TWI711	forage-high	4220	4203
000824-1005	TSME/XETE, XETE		early mid	mtdae	AB	TWI290	forage-high	4220	4203
000824-1200	TSME/XETE, XETE		early-mid	mt	Α	TWI290	forage-high	4220	4203
000824-1305	TSME/XETE, XETE		early-mid	mt	В	TWI748	forage-high	4203	4225
000824-1335	TSME/CLUN, CLUN		mid	It	A	TWI294	forage-high	4220	4223
000824-1405	TSME/CLUN, CLUN		early-mid	mt	A	TWI295	forage-high	3203	3203
000824-1605	TSHE/CLUN, CLUN		early-mid	mt	Α	TWI310	forage-high	4221	4225
000824-1650	TSME/CLUN, CLUN		early-mid	mt	A	TWI310	forage-high	4221	4203
000824-1735	ABGR/CLUN, XETE		early-mid	mt	Α	TWI310	forage-high	4221	4203
000824-1815	ABGR/CLUN, CLUN		late	lt	Α	TWI717	forage-high	4221	4221
000824-1855	TSME/CLUN, MEFE		early-late	lt	Α	TWI302	forage-high	4220	4221
000824-1930	TSHE/CLUN, XETE		late	lt	В	TWI251	forage-high	4221	4221
000825-0845		XETE	late	hedae	Α	TWI289	non-lynx	7300	3104
000825-0935		FEVI	late	hedae	Α	TWI289	non-lynx	7300	3104
000825-1020		CAGE	late	hedae	Α	TWI289	non-lynx	7300	3104
000825-1130		FEVI	late	hedae	Α	TWI709	non-lynx	3104	3104
000825-1450	TSHE/ASCA, ASCA		mid-late	mt	AB	MAS726	forage-low	4221	4221*
000825-1525	TSHE/CLUN, CLUN		mid	mt	В	MAS726	forage-low	4221	4221*
000825-1615	ABGR/CLUN, PHMA		mid-late	mt	AB	MAS243	forage-high	4221	4221
000825-1700	TSHE/CLUN, CLUN		early-mid	mt	A	MAS255	forage-high	4221	4221
000825-1730	THPL/CLUN, CLUN		mid	mt	A	MAS243	forage-high	4221	4221
000825-1800	TSHE/ASCA, ASCA		early-mid	mt	В	MAS255	forage-high	4221	4221
000825-1900	TSHE/CLUN, MEFE		mid	mt	В	MAS264	forage-high	4221	4221
000825-1935	TSME/XETE, MEFE		mid	ро	A	MAS804	forage-high	4225	4220
000826-0655	TSME/XETE, MEFE		mid	ро	В	MAS804	forage-high	4225	4220

Plot id	Plant association	Series	Seral status	Structural	Ecological	Polygon label	Lynx_habit	Assigned	Observed cover
				condition	Condition			cover class	class
000826-0720	ABGR/ACGL, ACGL		early	tbdau	С	MAS752	temp. non-lynx	3203	3203
000826-0755	ABGR/ACGL, ACGL		mid	mt	А	MAS269	forage-high	4222	4225
000826-0825	TSME/XETE, MEFE		mid	mt	В	MAS804	forage-high	4225	4220
010912-1447	TSHE/CLUN, CLUN		mid	mtdae	AB	ROP239	forage-low	4221	4221
010912-1539	TSHE/CLUN, CLUN		mid	mtmbu	AB	ROP239	forage-low	4221	4221
010912-1618	TSHE/CLUN, CLUN		mid	mtmbu	AB	ROP239	forage-high	4221	4221
010913-0945	TSME/XETE, XETE		mid	mtmbe	AB	ROP399	forage-high	4220	3203
010913-0946	TSME/XETE, XETE		mid-late	mtmbu	Α	ROP399	forage-low	4220	3203
010913-1006	TSME/XETE, XETE		mid	mtmbe	AB	ROP399	forage-high	4220	3203
010913-1103	TSME/XETE, XETE		mid	mtmbe	AB	ROP399	forage-low	4220	3203
010913-1105	TSME/XETE, XETE		mid	mtmbe	Α	ROP399	forage-low	4220	3203
010913-1121	TSME/XETE, XETE		mid	mtmbe	AB	ROP399	forage-low	4220	3203
010913-1500	TSME/XETE, XETE		mid	mtmae	А	MAS077	forage-high	4220	4220
010913-1508	ABLA/XETE, XETE		mid	mtmbe	Α	MAS077	forage-low	4220	4220
010913-1528	ABLA/PHMA		mid	mtdae	Α	MAS077	forage-low	4220	4220
010913-1551	TSME/XETE, XETE		mid	mtmbe	AB	MAS077	forage-low	4220	4220
010914-1149	ABGR/ACGL, PHMA		mid	mtdae	AB	MAS077	forage-low	4220	4220
010914-1246	ABGR/ACGL, PHMA		mid	Itdae	AB	MAS033	forage-high	4220	4221
010914-1323	ABLA/PHMA		mid	Itdae	AB	MAS033	forage-low	4220	4221
010914-1349	ABGR/ACGL, PHMA		mid	Itmau	AB	MAS056	forage-high	4222	4222
010914-1503	THPL/CLUN, MEFE		mid	Itdae	AB	MAS070	forage-low	4221	4221
010914-1520	ABGR/ACGL, PHMA		mid	ltmbu	Α	MAS070	forage-low	4221	4221
010914-1614	PSME/PHMA, PIPO		mid	Itmau	AB	MAS068	forage-high	4222	4222
010914-1723	TSME/XETE, XETE		mid	mtmbu	AB	MAS101	forage-high	4221	4220
010914-1730	TSME/XETE		mid	mtdau	А	MAS101	forage-high	4221	4220
010914-1745	ABLA/XETE, VAGL		mid-late	mtmbu	В	MAS676	forage-high	4222	4220
010914-1810	TSME/XETE, XETE		mid	mtdau	А	MAS101	forage-high	4221	4220
010914-1814	TSME/XETE, XETE		mid-late	mtmbu	Α	MAS654	forage-high	4220	4220

Plot id	Plant association	Series	Seral status	Structural	Ecological	Polygon label	Lynx_habit	Assigned	Observed cover
				condition	Condition			cover class	class
010914-1850	TSME/XETE, XETE		mid-late	mtmbu	В	MAS654	forage-high	4220	4220
010915-1025	ABLA/XETE, XETE		mid	pombe	AB	MAS114	forage-high	4220	4220
010915-1030	TSME/XETE, XETE		mid	pombe	Α	MAS114	forage-low	4220	4302
010915-1500	TSME/MEFE, MEFE		mid	mtmbu	Α	MAS163	forage-high	4220	4220
010915-1535	TSME/MEFE, MEFE		mid	pombu	AB	MAS163	forage-high	4220	4220
010915-1539	TSME/MEFE, XETE		mid-late	mtmbu	Α	MAS717	forage-high	4220	4220
010915-1620	TSME/MEFE, XETE		mid	mtmbu	Α	MAS573	forage-high	4220	4220
010915-1621	TSME/XETE		early-mid	mtmbu	Α	MAS573	forage-high	4220	4220
010915-1659	TSME/XETE, XETE		mid	mtmbu	Α	MAS163	forage-low	4220	4220
010915-1715	TSME/XETE, XETE		mid	missing	Α	MAS163	forage-high	4220	4220
010915-1800	TSME/XETE, XETE		mid	mtdau	Α	MAS408	forage-high	4221	4221
020820-1218	TSME/XETE, XETE		mid	mtmbu	Α	ROP928	non-lynx	4225	4215
020820-1351	TSME/XETE, XETE		mid	mtmbu	Α	ROP929	forage-high	4203	4221
020820-1519	TSME/XETE, XETE		mid	mtmae	Α	ROP989	forage-low	4220	4221
020820-1624	ABGR/CLUN, XETE		mid	mtmbu	Α	ROP970	forage-low	4225	4225
020820-1658	ABGR/VAGL		mid	mtmbe	Α	ROP452	forage-low	4222	4225
020820-1740	ABGR/VAGL		mid	Itobu	Α	ROP452	temp. non-lynx	4222	4225
020820-1803	ABGR/CLUN. XETE		mid	mtmae	Α	ROP969	forage-low	4225	4225
020820-1832	ABGR/CLUN, PHMA		early-mid	tbdau	Α	ROP447	temp. non-lynx	3202	3203
020820-1918	TSME/XETE, XETE		mid	mtmau	Α	ROP450	forage-low	4225	4225
020820-1956	TSME/MEFE, MEFE		mid	mtdau	Α	ROP929	forage-high	4203	4233
020821-1110	VAME/XETE		late	maobe	Α	ROP390	non-lynx	3104	3104
020821-1158	TSME/XETE, XETE		early-mid	pooau	A	ROP390	temp. non-lynx	3104	3104
020821-1221	TSME/XETE, XETE		mid	mtobu	A	ROP388	forage-high	4229	4220
020821-1251	TSME/XETE, XETE		mid	mtmbu	A	ROP388	forage-high	4229	4221
020821-1330	TSME/XETE, XETE		mid	mtmau	A	ROP388	forage-high	4229	4220
020821-1501	HODI/CARU		late	mbnae	A	ROP386	non-lynx	3104	3104
020821-1540	VAME/XETE		late	Isnae	Α	ROP386	non-lynx	3104	3104

Plot id	Plant association	Series	Seral status	Structural	Ecological	Polygon label	Lynx_habit	Assigned	Observed cover
1				condition	Condition			cover class	class
020821-1720	TSME/XETE, XETE		mid	mtmbu	Α	ROP385	forage-high	4222	4221
020821-1754	VAME/FEVI		mid	mbmae	Α	ROP386	non-lynx	3104	3104
020821-1830	TSME/MEFE, XETE		mid-late	mtmbu	Α	ROP386	forage-high	3104	4233
020821-1851	TSME/XETE, XETE		mid	mtdau	Α	ROP892	forage-high	3203	4220
020822-1220	TSME/XETE, LUHI		late	gtmbu	Α	SJB089	forage-low	4221	4204
020822-1326	TSME/MEFE, LUHI		late	gtmau	Α	ROP498	denning	4208	4204
020822-1441	XETE/CAGE		late	hedae	Α	TWI439	non-lynx	3104	3104
020822-1531	TSME/XETE, LUHI		mid	mtmbu	Α	ROP498	forage-high	4208	4204
020822-1622	TSME/XETE, VASC		late	Itmau	А	ROP982	forage-high	3104	4204
020822-1648	FEVI-AGTR		late	hedae	A	ROP980	non-lynx	3104	3101
020822-1812	TSME/XETE, XETE		late	Itmau	Α	SJB081	forage-high	4221	4220
020822-1835	TSME/XETE, XETE		late	Itmbu	AB	SJB089	forage-low	4221	4204
020822-1856	TSME/XETE, XETE		mid - late	mtoau	AB	SJB088	non-lynx	4225	4220
020822-1925	TSME/MEFE, XETE		mid	mtmbu	Α	SJB089	forage-high	4221	4220
020823-1002	TSME/XETE, VASC		mid-early	mtmau	Α	ROP946	forage-high	4220	4220
020823-1027	TSME/XETE, XETE		mid	mtmbu	Α	ROP946	forage-high	4220	4220
020823-1102	TSME/XETE, XETE		mid	mtmbu	Α	ROP944	forage-high	4220	4220
020823-1144	ABGR/ACGL, ACGL		late	ltmbu	Α	SJB094	forage-high	4225	4207
030801-1235	TSHE/GYDR?		mid	mtdae	Α	TWI763	forage-low	4221	4221
030801-1320	THPL/CLUN, CLUN		mid	mtdae	Α	TWI762	forage-low	4221	4221
030801-1415	ABGR/COOC		mid	mtdae	Α	TWI763	forage-low	4221	4221
030801-1440	ABGR/COOC		mid	mtdae	Α	TWI365	forage-low	4227	4225
030801-1505	TSHE/CLUN, CLUN		mid	mtdae	A	TWI762	forage-low	4221	4221
030801-1530	TSHE/CLUN, TETE		mid	mtmbe	A	TWI356	forage-low	4226	4225
030801-1615	TSME/XETE, XETE		early mid	mtoae	A	TWI358	temp. non-lynx	3202	3202
030801-1650	TSME/XETE, XETE		early mid	mtoae	A	TWI358	temp. non-lynx	3202	3202
030801-1800	GRAM MEADOW		late	hedae	A	TWI363	non-lynx	3104	3104
030801-1850	TSME/XETE, XETE		late	mtdae	A	TWI360	forage-high	4229	4204

Plot id	Plant association	Series	Seral status	Structural	Ecological	Polygon label	Lynx_habit	Assigned	Observed cover
				condition	Condition			cover class	class
030802-1125	TSME/XETE, LUHI		late	Itmbe	А	TWI665	forage-high	4208	4204
030802-1220	TSME/XETE, XETE		late	mtmbe	Α	TWI665	denning	4208	4204
030802-1330	TSME/MEFE, XETE		late	mtmbe	Α	TWI665	forage-low	4208	4204
030802-1435	TSME/XETE, XETE		late	mtmae	Α	TWI247	forage-high	4220	4220
030802-1455	TSME/MEFE, XETE		late	mtmae	Α	TWI247	temp. non-lynx	4220	4204
030802-1520	TSME/XETE, LUHI		late	mtmbe	Α	TWI247	forage-low	4220	4220
030802-1545	TSME/XETE, XETE		late	mtmbe	Α	TWI247	forage-low	4220	4220
030802-1615	TSME/XETE, XETE		late-pnc	Itmbe	А	TWI247	forage-low	4220	4204
030802-1700	TSME/MEFE, XETE		mid	pomae	Α	TWI298	forage-high	4208	4204
030802-1720	TSME/MEFE, XETE		late	Itmbe	Α	TWI298	forage-high	4208	4204
030802-1800	TSME/XETE, XETE		mid	mtmae	А	TWI714	forage-high	4220	4220
030803-1115	FEVI/ASFO		late	hedae	Α	TWI297	non-lynx	3104	3104
030803-1315	PREM/AGTR		late	maoae	Α	TWI297	non-lynx	3104	3104
030803-1425	SPBE/AGTR		late	mamae	Α	TWI297	non-lynx	3104	3104
030803-1540	FEVI-CAPU		late	Isoae	Α	TWI297	non-lynx	3104	3104
030803-1650	FEVI-AGTR		late	hedae	Α	TWI297	non-lynx	3104	3104
030804-1638	ABLA/CACA, LEGL		mid	pombu	В	WDM033	forage-high	4204	4208
030804-1717	TSME/MEFE, XETE		mid	pomae	В	WDM033	forage-high	4204	3104
030804-1808	TSME/STAM, MEFE		late	Itmbu	В	WDM031	forage-high	4220	4220
030805-1105	TSME/XETE, LUHI		mid	mtdau	А		forage-low		
030805-1142	TSME/MEFE, LUHI		late	Itdau	А	WDM041	forage-low	3201	4204
030805-1200	ABLA/XETE, XETE		late	mtoae	Α		non-lynx		
030805-1243	TSME/XETE, VASC		mid	mtmbu	A	WDM043	forage-low	4204	4208
030805-1317	TSME.XETE, XETE		late	Itmbu	А	WDM043	forage-low	4204	4204
030805-1345	TSME/MEFE, LUHI		mid-late	Itmbu	А	WDM043	forage-high	4204	4204
030805-1516	TSME/XETE, LUHI		mid	mtmau	A	WDM047	forage-high	7300	4204
030805-1640	PHEM		late		А	WDM047	non-lynx	7300	3203
030805-1742	TSME/MEFE, LUHI		late	gtmbu	Α		forage-low		

Plot id	Plant association	Series	Seral status	Structural	Ecological	Polygon label	Lynx_habit	Assigned	Observed cover
				condition	Condition			cover class	class
030805-1834	TSME/LUHI		mid	mtmbu	Α		forage-low		
030805-1915	FEVI-CAHO		late	hedae	Α	WDM074	non-lynx	4204	3104
030805-1956	TSME/LUHI		mid	mtmbu	А	WDM074	forage-high	4204	4204
030806-0620	FEVI-CAHO		late	hedae	А	WDM090	non-lynx	4204	3104
030806-1010	TSME/CLUN		mid	mtmbu	BC	WDM023	temp. non-lynx	4208	4208
030806-1023	TSME/CLUN, MEFE		mid	pombu	AB	WDM031	forage-high	4220	4220
030806-1040	DECE GRAM MEADOW		late	hedae	AB	WDM034	non-lynx	3203	3203
030806-1057	TSME/CLUN, MEFE		mid	mtdau	AB	WDM033	forage-low	4204	4204
030806-1105	ABLA/CACA, LEGL		mid	mtmae	Α	WDM023	forage-high	4208	3104
030806-1120	TSME/CLUN, MEFE		mid-late	mtmbu	AB	WDM023	forage-high	4208	4204
030806-1155	TSME/CLUN, MEFE		mid	mtmbu	В	WDM023	forage-high	4208	4204
030806-1310	TSME/CLUN, CLUN		mid	mtmae	В	WDM036	temp. non-lynx	4220	4220
030806-1324	TSME/CLUN, MEFE		mid	mtmbu	Α	WDM036	forage-high	4220	4220
030806-1330	TSME/CLUN, MEFE		mid	mtobe	Α	WDM036	temp. non-lynx	4220	4220
030806-1345	ABLA/STAM, STAM		mid	mtmau	В	WDM036	non-lynx	4220	4220
030806-1440	ABLA/STAM, LICA		mid	mtobu	AB	WDM036	temp. non-lynx	4220	4220
030806-1450	TSME/MEFE		early-mid	poobu	С	WDM036	temp. non-lynx	4220	4220
030806-1505	TSME/STAM, MEFE		mid	mtmbu	A	WDM036	forage-high	4220	4220
030806-1536	TSME/STAM, MEFE		early	pooau	В	WDM036	temp. non-lynx	4220	4202

Structural Condition

A five character string incorporating code for height, canopy cover, and canopy layering (strata) is given as follows:

(strata) is given as	follows: Code	Description
Height classes: Herbland Shrubland	he Is Ma Mb ta tb	herbland. Grasses and herbs the only lifeform present. low shrub. Shrubs are $0 - 1.5$ feet tall. medium shrub. Shrubs are $1.6 - 2.5$ feet tall. medium tall shrub. Shrubs are $2.6 - 4.0$ feet tall. tall shrub. Shrubs are $4 - 6.5$ feet tall. very tall shrub. Shrubs are ≥ 6.5 (and < 16.5) feet tall. trees, if present, are < 1 inch diameter at breast height (dbh); grasses, herbs, or shrubs may be dominant (refer to previous classes).
Cover classes:	sa po mt It vt na oa ob ma mb da	sapling tree. 20 trees per acre 1 - 4.9 inches dbh. pole tree. 15 trees per acre 5 - 8.9 inches dbh. medium tree. 10 trees per acre 9 - 20.9 inches dbh. large tree. 10 trees per acre 21 - 31.9 inches dbh. giant tree. 5 trees per acre > 31.9 inches dbh. < 10 percent canopy cover. ≥ 10 and < 15 percent canopy cover. ≥ 15 and ≤ 25 percent canopy cover. > 25 and ≤ 40 percent canopy cover. > 40 and ≤ 66 percent canopy cover. > 66 percent cover.
Shrub strata	n e u	no strata. one stratum with < 30 percent difference in height. Two or more strata (of the same life form) with > 30 percent difference in height. If shrubland, a second shrub strata must have ≥ 25 percent cover. If herbland or grassland, a second herb or grass strata must have ≥ 10 percent cover (including cryptograms).

Ecological Condition

Code Description

- A Pristine condition. Evidence of post-industrial human-caused disturbance is absent. Exotic species are absent
- B Little evidence of post-industrial human-caused disturbance is present. Stand composition and structure is predominantly natural. Exotic species are only common (< one percent cover).
- C Post-industrial human-caused disturbance is apparent. Stand composition and structure is altered. Exotic species are well represented to abundant (5 25 percent cover)
- D Evidence of post-industrial human-caused disturbance is prevalent. Stand composition and structure is altered. Native species are present, but are in peril of loss. Increasers dominate the stand. Invader species are a significant compositional component.
- F Native stand composition, structure, and function are significantly altered Re-establishment of native stand composition, structure, and function will require large energy inputs.

¹ This applies to the largest trees present. A class is determined by the average diameter at breast height (dbh) of the number of trees per acre indicated.

Appendix 3. Vascular plant species observed during the 2000 through 2003 field seasons within Latour Creek and Pine Creek LAUs. Species are listed alphabetically by life form. Distribution within the study area is indicated by study site. Nomenclature follows Hitchcock and Cronquist (1973).

Species	Common Name	Ahrs Canyon	Butler Creek	Fortynine Meadows	Highland- Douglas Creeks	Latour Peak	Lookout Mountain	Point 6168	Rochat Peak	Street- Rochat Creeks	Upper Hunter Creek	West Fork Pine Creek
Trees		L	1		I.	l	L		l	l	l	l
Abies grandis	grand fir	Х	х		Х					Х	Х	Х
Abies lasiocarpa	subalpine fir	Х	х	х	х	х	х	х		х	х	х
Betula papyrifera	paper birch				х							
Larix occidentalis	western larch		х		х	х			х	х	х	х
Picea engelmannii	Engelmann spruce	Х		Х	х	х			х	Х		Х
Pinus albicaulis	whitebark pine						х					
Pinus contorta	lodgepole pine	Х	х		х	х	х	х	х	х		х
Pinus monticola	western white pine		х	Х	х	х	х		х	Х	х	Х
Pinus ponderosa	ponderosa pine				х				х			х
Populus tremuloides	quaking aspen				х				х			
Populus trichocarpa	quaking aspen	Х										
Pseudotsuga menziesii	Douglas-fir	Х	х		х	Х		х	х	х	х	Х
Rhamnus purshiana	Pursh's buckthorn								х			
Taxus brevifolia	Pacific yew										х	Х
Thuja plicata	western red cedar		х		х				х		х	Х
Tsuga heterophylla	western hemlock				х	х			х		х	Х
Tsuga mertensiana	mountain hemlock	Х	х	х	х	х	х	х	х	х	х	Х
Shrubs			I	1			l	1	l	ı		1
Acer glabrum	Rocky Mountain maple	Х	х		х	х		х	х	х	х	х
Alnus sinuata	Sitka alder		х		х	х			х		х	х
Amelanchier alnifolia	Saskatoon serviceberry	х	х		х	х		х	х	х	х	х
Berberis repens	creeping barberry				х							х
Cassiope mertensiana	western moss heather			Х								

Species	Common Name	Ahrs Canyon	Butler Creek	Fortynine Meadows	Highland- Douglas Creeks	Latour Peak	Lookout Mountain	Point 6168	Rochat Peak	Street- Rochat Creeks	Upper Hunter Creek	West Fork Pine Creek
Shrubs (continued)		•		•	•	•	•	•	•	•		
Ceanothus velutinus	snowbrush ceanothus				Х			х	х	Х	х	
Cornus stolonifera	redosier dogwood											Х
Holodiscus discolor	oceanspray	х	х		х	х			х	х	х	х
Juniperus communis	common juniper								х			
Kalmia microphylla	alpine laurel			х								
Ledum glandulosum	western Labrador tea			х								
Lonicera ciliosa	orange honeysuckle				Х							
Lonicera involucrata	twinberry honeysuckle			Х								
Lonicera utahensis	Utah honeysuckle	Х	х	X	Х	х	х	х	Х	х	х	Х
Menziesia ferruginea	rusty menziesia	Х	х	Х	Х	Х	х		х	х	х	Х
Pachistima myrsinites	boxwood	Х	х		Х	Х			х	х	х	Х
Philadelphus lewisii	Lewis' mock orange				х				х			
Phyllodoce empetriformis	pink mountainheath						х	х				
Physocarpus malvaceus	mallow ninebark	Х	х		Х					х	х	Х
Prunus emarginata	bitter cherry	Х			х	х		х	х	х		
Ribes hudsonianum	northern black currant			х								
Ribes lacustre	prickly currant			х		Х			х			
Ribes montigenum	gooseberry currant			х		х	х					
Ribes viscosissimum	sticky currant					Х			х	х		Х
Ribes viscosissimum viscosissimum	sticky currant		х									
Rosa gymnocarpa	dwarf rose	х	х		х	х			х	х	х	х
Rubus idaeus	American red raspberry						х					
Rubus parviflorus	thimbleberry	Х	х		х	х			х	х	х	Х
Salix drummondiana	Drummond's willow			х								

Species	Common Name	Ahrs Canyon	Butler Creek	Fortynine Meadows	Highland- Douglas Creeks	Latour Peak	Lookout Mountain	Point 6168	Rochat Peak	Street- Rochat Creeks	Upper Hunter Creek	West Fork Pine Creek
Shrubs (continued)					I.		I.	•	l.			l
Salix scouleriana	Scouler's willow	Х	х		х	х			х	Х	х	Х
Sambucus cerulea	blue elderberry								х			
Sambucus racemosa	red elderberry	х	х			х	х		х		х	
Sambucus spp.	elderberry	х										
Sorbus scopulina	Greene's mountain ash	х	х		х	х	х	х	х	х	х	Х
Sorbus sitchensis	western mountain ash					х		х	х			
Spiraea betulifolia	white spirea	х	х		х	х		х	х	х	х	х
Spiraea densiflora	subalpine spirea					х		х	х			
Symphoricarpos albus	common snowberry	х			х							
Vaccinium globulare	globe huckleberry	х	х	X	Х	Х		х	Х	х	х	Х
Vaccinium membranaceum	thinleaf huckleberry	х	х		х	х	х	х	х	х	х	х
Vaccinium myrtillus	whortleberry	Х				х		х	х			
Vaccinium scoparium	grouse whortleberry	Х		х	х	х	х	х	х	х		Х
Herbs												
Achillea millefolium	common yarrow	х		Х	х	х		х	х	х	х	
Aconitum columbianum	Columbian monkshood								Х			Х
Actaea rubra	red baneberry		х						х		х	х
Adenocaulon bicolor	American trailplant	х	х		х				х	х	х	х
Agastache urticifolia	nettleleaf giant hyssop	х										
Agoseris aurantiaca	orange agoseris	х				х	х		х	х		
Agoseris grandiflora	big flower agoseris											Х
Agoseris retrorsa	spearleaf agoseris					х		х	х			
Anaphalis margaritacea	western pearly everlasting	х	х	х	х	х	х		х			
Anemone oregana	Oregon anemone		х			х			х		х	х
Anemone piperi	Piper's anemone	х	х		х		х		Х	Х	Х	Х

Species	Common Name	Ahrs Canyon	Butler Creek	Fortynine Meadows	Highland- Douglas Creeks	Latour Peak	Lookout Mountain	Point 6168	Rochat Peak	Street- Rochat Creeks	Upper Hunter Creek	West Fork Pine Creek
Herbs (continued)		•	•	•				•		•	•	
Antennaria microphylla	littleleaf pussytoes	Х	х	х		х	Х	х	х	х		
Antennaria racemosa	raceme pussytoes		х		Х				х			Х
Antennaria umbrinella	brown pussy-toes						Х					
Apocynum androsaemifolium	spreading dogbane				Х				х			Х
Aquilegia flavescens	yellow columbine								х			
Arenaria capillaris	slender mountain sandwort					Х	х	х	х			
Arenaria congesta	ballhead sandwort					х		х	х	х		
Arenaria kingii	King's sandwort	Х				х			х	х		
Arenaria macrophylla	bigleaf sandwort	Х	х		х	х			х	х	х	Х
Arnica cordifolia	heartleaf arnica	Х	х	х	х	х	х	х	х	х	х	Х
Asarum caudatum	British Columbia wildginger		х			х			х		х	Х
Aster foliaceus	leafy aster	Х				Х	х		х			Х
Aster integrifolius	thickstem aster								х			
Aster spp.	aster			х		х		х	х	х		
Besseya rubra	red besseya									х		
Brickellia grandiflora	tasselflower brickellbush							х	х			
Calochortus elegans	elegant mariposa lily					х	х	х	х	х		
Calochortus eurycarpus	white mariposa lily	Х										
Caltha leptosepala	white marsh marigold			х								
Campanula rotundifolia	bluebell bellflower	Х	х			х		х	х	х		
Castilleja hispida	harsh Indian paintbrush	х										
Castilleja hispida acuta	harsh paintbrush								х			
Castilleja miniata	giant red Indian paintbrush		Х			х	х					
Castilleja miniata miniata	giant red Indian paintbrush								х			
Castilleja spp.	Indian paintbrush						Х					

Species	Common Name	Ahrs Canyon	Butler Creek	Fortynine Meadows	Highland- Douglas Creeks	Latour Peak	Lookout Mountain	Point 6168	Rochat Peak	Street- Rochat Creeks	Upper Hunter Creek	West Fork Pine Creek
Herbs (continued)												
Centaurea diffusa	white knapweed										х	
Centaurea maculosa	spotted knapweed				Х							
Chimaphila menziesii	little prince's pine	х	х		Х				х	х	х	х
Chimaphila umbellata	pipsissewa	х	х	х	Х	х		х		х	х	х
Chrysanthemum leucanthemum	oxeye daisy		х		Х							
Circaea alpina	small enchanter's nightshade		х									х
Cirsium arvense	Canada thistle				Х							
Clintonia uniflora	bride's bonnet	Х	х	х	Х	х			х	х	х	Х
Collinsia parviflora	maiden blue eyed Mary									х		
Coptis occidentalis	Idaho goldthread		х	х	Х	х			х	х	х	Х
Corallorhiza maculata	spotted coral-root		х		Х							
Corallorhiza mertensiana	Mertens' coral-root	х	х			х						х
Dicentra formosa	bleeding heart								х			
Disporum hookeri	drops of gold	Х	х			х			х		х	Х
Dodecatheon pauciflorum	darkthroat shootingstar						Х					
Dodecatheon spp.	shootingstar			х								
Epilobium angustifolium	fireweed	Х	х	х	Х	х	Х	х	х	х	х	
Epilobium glaberrimum	glaucus willowherb								х			
Epilobium spp.	willowherb							х				
Eriogonum flavum	alpine golden buckwheat						х		х	х		
Eriogonum heracleoides	parsnipflower buckwheat								х			
Eriogonum umbellatum	sulphur-flower buckwheat	х				х				х		
Eriogonum umbellatum	sulfur flower					х	х	х	х			
subalpinum												
Erythronium grandiflorum	yellow avalanche-lily	Х			Х	х		х	Х	х		

Species	Common Name	Ahrs Canyon	Butler Creek	Fortynine Meadows	Highland- Douglas Creeks	Latour Peak	Lookout Mountain	Point 6168	Rochat Peak	Street- Rochat Creeks	Upper Hunter Creek	West Fork Pine Creek
Herbs (continued)	<u> </u>	•			•							
Fragaria vesca	woodland strawberry	Х			Х						Х	
Frasera spp.	green gentian	х							х			
Galium triflorum	fragrant bedstraw	х	х	х	Х	х			х		х	х
Gaultheria ovatifolia	Western teaberry			х								
Gayophytum spp.	groundsmoke									х		
Gentiana calycosa	Rainier pleated gentian			х								
Gentiana calycosa calycosa	Rainier pleated gentian								х			
Geum macrophyllum	largeleaf avens		х									
Geum triflorum	old man's whiskers					х						
Gilia aggregata	scarlet gilia	х				х						
Goodyera oblongifolia	western rattlesnake plantain	х	х		х	х	х		х	х	х	х
Habenaria saccata	slender bog orchid								х			
Habenaria unalascensis	slender-spire orchid								х			
Hedysarum occidentale	western sweetvetch					х						Х
Helianthella uniflora	oneflower helianthella				х	х			х			Х
Heracleum lanatum	common cowparsnip											х
Heuchera cylindrica	roundleaf alumroot					х						х
Heuchera cylindrica glabella	roundleaf alumroot								х			
Hieracium albertinum	western hawkweed	х				х	х					
Hieracium albiflorum	white hawkweed	х	х	х	Х	х	х	х	х		х	х
Hieracium cynoglossoides	houndstongue hawkweed	х				х		х	х	х		
Hieracium gracile	slender hawkweed	х				х	х	х	х			
Hieracium pratense	meadow hawkweed		х									
Hypericum formosum	western St. John's-wort	х										
Hypericum formosum scouleri	western St. John's-wort					х		х	х			

Species	Common Name	Ahrs Canyon	Butler Creek	Fortynine Meadows	Highland- Douglas Creeks	Latour Peak	Lookout Mountain	Point 6168	Rochat Peak	Street- Rochat Creeks	Upper Hunter Creek	West Fork Pine Creek
Herbs (continued)												
Hypericum perforatum	common St. Johnswort	Х	х		х							
Hypericum spp.	St. Johnswort			х								
Hypopitys monotropa	pinesap				х				х	х	х	
Ligusticum canbyi	Canby's licorice-root					х	х		х			
Ligusticum spp.	licorice-root			х								
Linnaea borealis	twinflower			х	х		х				х	Х
Listera convallarioides	broadlipped twayblade	х	х				х					
Lomatium dissectum	fernleaf biscuitroot								х	х		
Lomatium spp.	biscuitroot					х		х				
Lomatium triternatum	nineleaf biscuitroot	Х							Х	Х		
Lupinus argenteus argenteus	silvery lupine								х			
Lupinus polyphyllus	bigleaf lupine	Х				х				х		
Lupinus polyphyllus burkei	lupine				х				х			
Lupinus spp.	lupine			Х	Х	х		х	х			
Microseris nutans	nodding microceris					х		х	х			
Microseris troximoides	weevil prairie-dandelion					х						
Mimulus lewisii	purple monkeyflower						х					
Mimulus moschatus	muskflower											х
Mitella pentandra	fivestamen miterwort				Х	х			х		х	
Mitella spp.	miterwort						х		х			
Mitella stauropetala	smallflower miterwort		х						х			
Montia cordifolia	heartleaf springbeauty					х			х			Х
Oplopanax horridum	Devil's club											Х
Osmorhiza chilensis	sweetcicely	х	х		х	х	х		х	х	х	Х
Osmorhiza purpurea	purple sweetroot					х		х				

Species	Common Name	Ahrs Canyon	Butler Creek	Fortynine Meadows	Highland- Douglas Creeks	Latour Peak	Lookout Mountain	Point 6168	Rochat Peak	Street- Rochat Creeks	Upper Hunter Creek	West Fork Pine Creek
Herbs (continued)	•	•	•	•					•	•	•	
Pedicularis bracteosa	bracted lousewort	Х	х	Х	Х	Х	Х		Х	х		Х
Pedicularis contorta	coiled lousewort	Х	х			х	Х		х	х		Х
Pedicularis groenlandica	elephanthead lousewort			Х					х			
Pedicularis racemosa	sickletop lousewort	Х	х	х		х	Х		х			
Penstemon attenuatus	sulphur penstemon	Х		х		х		х		х		Х
Penstemon attenuatus	taper-leaved penstemon		х						х			
attenuatus												
Penstemon fruticosus	bush penstemon	Х				х	Х	х	х			
Penstemon humilis	low beardtongue						Х					
Penstemon lyallii	Lyall's beardtongue	Х				х		х	х	Х		
Phacelia hastata	silverleaf phacelia				Х							
Phlox diffusa	spreading phlox					х	Х	х				
Plantago major	common plantain				Х							
Pleuricospora fimbriolata	fringed pinesap					х						
Polemonium occidentale	western polemonium	Х				х		х	х			
Polemonium pulcherrimum	Jacob's-ladder			х		х	х			х		
Polygonum bistortoides	American bistort					х						
Polygonum phytolaccaefolium	fleeceflower	Х				х		х	х	х		Х
Prunella vulgaris	common selfheal		х		х							
Pterospora andromedea	woodland pinedrops	Х			х				х	х		
Pyrola asarifolia	liverleaf wintergreen	Х	х		х	х			х	х	х	Х
Pyrola picta	whiteveined wintergreen										х	
Pyrola secunda	sidebells pyrola	х	Х	х	х	х	Х	Х	х	x	х	х
Rudbeckia spp.	coneflower											Х
Rumex occidentalis	western dock		х									

Species	Common Name	Ahrs Canyon	Butler Creek	Fortynine Meadows	Highland- Douglas Creeks	Latour Peak	Lookout Mountain	Point 6168	Rochat Peak	Street- Rochat Creeks	Upper Hunter Creek	West Fork Pine Creek
Herbs (continued)			<u> </u>		l .	<u> </u>		<u> </u>	l .	<u> </u>	Į	
Sanguisorba sitchensis	Canadian burnet			х			Х					
Saxifraga adscendens	wedgeleaf saxifrage								х			
Saxifraga cernua	nodding saxifrage								х			
Saxifraga ferruginea	russethair saxifrage								х			
Saxifraga spp.	saxifrage			х								
Sedum lanceolatum	spearleaf stonecrop					х			х			
Senecio integerrimus	lambstongue ragwort				х		Х		х	х		
Senecio megacephalus	rocky ragwort					х						
Senecio serra	tall ragwort			х	х							
Senecio spp.	ragwort			х				х	х			х
Senecio triangularis	arrowleaf ragwort	Х	х	х		х	Х		х		х	х
Silene douglasii	seabluff catchfly					х	Х					
Silene menziesii	Menzies' campion				х							
Silene parryi	Parry's silene	Х				х		х	х			
Silene scouleri	simple campion								х			
Smilacina racemosa	false Solomon's seal	Х	х		х	х			х	х	х	х
Smilacina stellata	false Solomon's seal	Х	х	х	х	х			х	х	х	х
Spiranthes romanzoffiana	hooded ladies'-tresses			х								
Stellaria media	common chickweed					х						
Stellaria nitens	shiny chickweed								х			
Stenanthium occidentale	western featherbells								х			
Streptopus amplexifolius	claspleaf twistedstalk					х			х			х
Synthyris missurica	tailed kittentails					х			х			
Thalictrum fendleri	Fendler's meadow-rue	Х							х	х	х	х
Thalictrum occidentale	western meadow-rue		х	х	х	х	Х		х			Х

Species	Common Name	Ahrs Canyon	Butler Creek	Fortynine Meadows	Highland- Douglas Creeks	Latour Peak	Lookout Mountain	Point 6168	Rochat Peak	Street- Rochat Creeks	Upper Hunter Creek	West Fork Pine Creek
Herbs (continued)	1	1			ı				l	I.		
Tiarella trifoliata	threeleaf foamflower	Х	х	Х		Х					х	Х
Tiarella trifoliata unifoliata	foamflower		х									
Tofieldia glutinosa	sticky tofieldia			х								
Trautvetteria caroliniensis	Carolina bugbane			х			Х		х			х
Trifolium longipes	longstalk clover		х		х							
Trifolium repens	white clover		х		х							
Trillium ovatum	Pacific trillium	Х	х			х			х	Х	х	Х
Valeriana sitchensis	Sitka valerian	Х	х		Х	х	Х		х			Х
Veratrum spp.	false hellebore											Х
Veratrum viride	green false hellebore	Х		х	х	х	Х	х	х		х	
Veronica americana	American speedwell		х									
Veronica cusickii	Cusick's speedwell							х	х			
Viola glabella	pioneer violet		х			х			х			Х
Viola orbiculata	darkwoods violet	Х		X	Х	Х	Х	х	х	Х	х	Х
Viola spp.	violet		х			х						Х
Xerophyllum tenax	common beargrass	Х	х	X	Х	Х	Х	х	х	Х	х	Х
Grasses, Sedges, and Rushes	}			1		I			I	I		1
Agropyron spicatum	bluebunch wheatgrass				Х				х			
Agropyron spp.	wheatgrass							х		Х		
Agropyron trachycaulum	slender wheatgrass					х						
Bromus spp.	brome					х					х	х
Bromus vulgaris	Columbia brome				х		Х					
Bromus vulgaris vulgaris	Columbia brome		х									
Calamagrostis canadensis	bluejoint			х			Х		х			
Calamagrostis purpurascens	purple reedgrass	х			х		Х		Х			

Species	Common Name	Ahrs Canyon	Butler Creek	Fortynine Meadows	Highland- Douglas Creeks	Latour Peak	Lookout Mountain	Point 6168	Rochat Peak	Street- Rochat Creeks	Upper Hunter Creek	West Fork Pine Creek
Grasses, Sedges, and Rushes	(continued)									•	•	
Calamagrostis rubescens	pinegrass	х	х		Х	х			х	х		Х
Calamagrostis tweedyi	Tweedy's reedgrass				Х				х			
Carex aquatilis	water sedge								Х			
Carex arcta	northern cluster sedge		х									
Carex concinnoides	northwestern sedge		х		Х				Х			Х
Carex geyeri	Geyer's sedge	х		х	Х	х	х	х	Х	х	х	
Carex hoodii	Hood's sedge						х					
Carex laeviculmis	smoothstem sedge		х									
Carex mertensii	Mertens' sedge								х			
Carex nigricans	black alpine sedge	х					х	х	х			
Carex paysonis	Payson's sedge						х					
Carex rossii	Ross' sedge	х	х	х	Х	х	х	х	Х	х		Х
Carex spp.	sedge							х				
Dactylis glomerata	orchardgrass				Х							
Danthonia intermedia	timber oatgrass					х			Х	х		
Elymus glaucus	blue wildrye	Х		Х	Х		х		Х	х		Х
Festuca idahoensis	Idaho fescue					х	х					
Festuca idahoensis idahoensis	Idaho fescue								Х			
Festuca occidentalis	western fescue		х						Х	х		
Festuca viridula	greenleaf fescue	х			Х	х	х	х	х	х		
Juncus ensifolius	swordleaf rush				Х		х					
Juncus parryi	Parry's rush	х				х		х	х			
Luzula hitchcockii	Hitchcock's smooth woodrush	х		х		х	х	Х	Х	Х		х
Luzula spicata	spiked woodrush								х			
Phleum pratense	timothy				Х						х	

Species	Common Name	Ahrs Canyon	Butler Creek	Fortynine Meadows	Highland- Douglas Creeks	Latour Peak	Lookout Mountain	Point 6168	Rochat Peak	Street- Rochat Creeks	Upper Hunter Creek	West Fork Pine Creek
Grasses, Sedges, and Rushes	(continued)											
Poa annua	annual bluegrass								х			
Poa secunda	Sandberg bluegrass								х			
Trisetum spicatum	spike trisetum						х		х			
Ferns and Mosses			•		I.	•		•	I.	I.		
Athyrium filix-femina	common ladyfern		х						х		х	Х
Cheilanthes feei	slender lipfern								х			
Cheilanthes gracillima	lace lipfern							х	х			
Cryptogramma crispa	rock-brake	х				х			х			
Dryopteris austriaca	mountain wood fern											Х
Dryopteris filix-mas	male fern		х			х						
Equisetum arvense	field horsetail			х					х			
Gymnocarpium dryopteris	western oakfern			х		х			х		х	Х
Lycopodium spp.	clubmoss			х			Х					
Polystichum lonchitis	northern hollyfern	х	х			х			х		х	Х
Polystichum munitum	western swordfern		х						х		х	х
Polystichum munitum munitum	western swordfern				х	х						
Pteridium aquilinum	western brackenfern	Х	х		Х	х			Х	Х	х	Х
Selaginella wallacei	Wallace's spikemoss								х	х		
Sphagnum spp.	sphagnum								х			
Thelypteris limbosperma	woodfern								х			